





844.872.4289 www.nikolaisenlandcompany.com



Property Information

Welcome Prospective Bidders!

This online-only land auction consists of 1,280 +/- deeded acres of fantastic farmland being sold as seven parcels. The parcels contain a total of 1,227.77 FSA cropland acres. This sale consists outstanding cropland located 7 miles east of Cando, ND with Parcels 1-6 being contiguous and Parcel 7 located 1 mile south.









Tom Nikolaisen, Jr. Auctioneer, Attorney, Realtor Office: 701.968.4455 Cell: 701.303.0395 tom@nikolaisenlandcompany.com

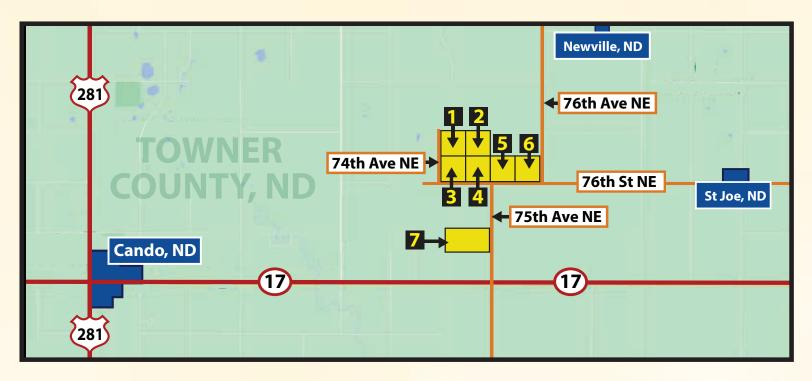


Amy Nikolaisen Auctioneer, Broker, Realtor Office: 701.968.4455 Cell: 701.303.0392 amy@nikolaisenlandcompany.com

Property Location




7 Miles East of Cando, ND!



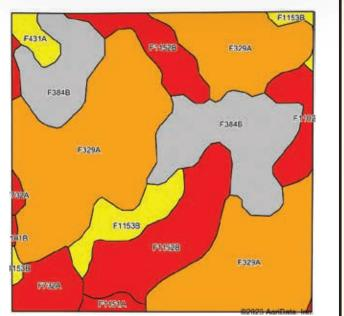
Parcels 1-6 Feature 960 Acres of Contiguous Land!





Deeded Acres: 160 +/- **Legal:** NW¹/₄ 9-158-65 (Bethel Township) **FSA Cropland Acres:** 158.8 +/-**Real Estate Taxes (2022):** \$1,014.87

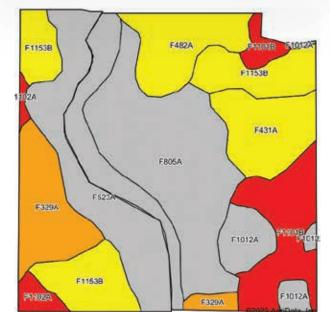
Crop	Acres	Yield		
Wheat	483.37	57 bu.		
Sunflowers	5.49	1,287 lbs.		
Soybeans	157.50	32 bu.		
Barley	5.56	51 bu.		
Canola	110.03	1,620 lbs.		
Total: 761.95 Acres				
*Note: Base Acres Include Parcels 1-6				



Code	Soil Description	Acres	Percent of field	PI Legend	Non-Irr Class *c	Productivity Index
F329A	Wyndmere fine sandy loam, 0 to 2 percent slopes	77.07	48.5%		llle	60
F384B	Maddock-Hecla loamy fine sands, 0 to 6 percent slopes	30.22	19.0%		lVe	46
F1152B	Balaton-Souris-Svea loams, 0 to 4 percent slopes	25.02	15.8%		lle	77
F1153B	Souris-Balaton-Svea loams, 0 to 4 percent slope	8.65	5.4%		lle	82
F732A	Swenoda-Barnes fine sandy loams, 0 to 3 percent slopes	7.48	4.7%		llle	76
F1102A	Hamerly-Wyard-Tonka complex, 0 to 3 percent slopes	5.77	3.6%		lle	72
F431A	Bearden silt loam, 0 to 2 percent slopes	2.67	1.7%		lle	81
F1151A	Wyard-Souris-Balaton loams, 0 to 3 percent slopes	1.68	1.1%		lle	79
F1101B	Hamerly-Wyard loams, 0 to 4 percent slopes	0.24	0.2%		lle	73
Weighted Average				2.91	63	







Deeded Acres: 160 +/-Legal: NE¹/₄ 9-158-65 (Bethel Township) FSA Cropland Acres: 153.12 +/-(FSA Will Determine Exact Acres) Real Estate Taxes (2022): \$1,205.10

Crop	Acres	Yield			
Wheat	483.37	57 bu.			
Sunflowers	5.49	1,287 lbs.			
Soybeans	157.50	32 bu.			
Barley	5.56	51 bu.			
Canola	110.03	1,620 lbs.			
Total: 761.95 Acres					
*Note: Base	Acres Includ	e Parcels 1-6			

Code	Soil Description	Acres	Percent of field	PI Legend	Non-Irr Class *c	Productivity Index
F805A	Bearden-Colvin silt loams, saline, 0 to 2 percent slopes	34.57	22.6%		IVw	49
F523A	Lowe-Fluvaquents, channeled complex, 0 to 2 percent slopes, frequently flooded	32.10	21.0%		Vlw	21
F1153B	Souris-Balaton-Svea loams, 0 to 4 percent slope	21.56	14.1%		lle	82
F1101B	Hamerly-Wyard loams, 0 to 4 percent slopes	16.51	10.8%		lle	73
F329A	Wyndmere fine sandy loam, 0 to 2 percent slopes	14.20	9.3%		llle	60
F431A	Bearden silt loam, 0 to 2 percent slopes	12.06	7.9%		lle	81
F482A	Great Bend-Overly silt loams, 0 to 2 percent slopes	11.72	7.7%		llc	85
F1012A	Parnell-Vallers, saline, complex, 0 to 2 percent slopes	7.61	5.0%		Vw	33
F1102A	Hamerly-Wyard-Tonka complex, 0 to 3 percent slopes	2.79	1.8%		lle	72
	Weighted Average 3.53 56.3					

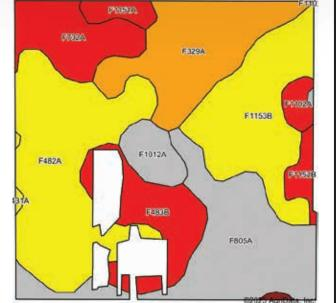


Deeded Acres: 160 +/-Legal: SW¹/4 9-158-65 (Bethel Township) FSA Cropland Acres: 145.46+/-Real Estate Taxes (2022): \$1,301.19 Other: Cone-Bottom Bins & Fans Excluded

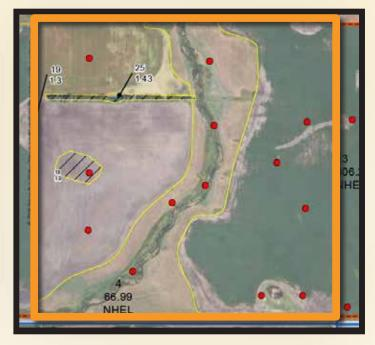
Crop	Acres	Yield		
Wheat	483.37	57 bu.		
Sunflowers	5.49	1,287 lbs.		
Soybeans	157.50	32 bu.		
Barley	5.56	51 bu.		
Canola	110.03	1,620 lbs.		
Total: 761.95 Acres				
*Note: Base Acres Include Parcels 1-6				

Parcel 3

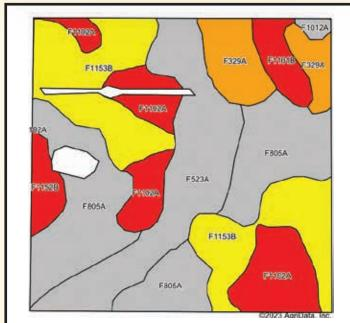




Code	Soil Description	Acres	Percent of field	PI Legend	Non-Irr Class *c	Productivity Index
F482A	Great Bend-Overly silt loams, 0 to 2 percent slopes	34.62	23.8%		llc	85
F805A	Bearden-Colvin silt loams, saline, 0 to 2 percent slopes	27.58	19.0%		IVw	49
F1153B	Souris-Balaton-Svea loams, 0 to 4 percent slope	24.21	16.6%		lle	82
F329A	Wyndmere fine sandy loam, 0 to 2 percent slopes	22.24	15.3%		llle	60
F732A	Swenoda-Barnes fine sandy loams, 0 to 3 percent slopes	11.83	8.1%		llle	76
F483B	Great Bend-Zell silt loams, 2 to 6 percent slopes	11.32	7.8%		lle	75
F1012A	Parnell-Vallers, saline, complex, 0 to 2 percent slopes	5.23	3.6%		Vw	33
F1151A	Wyard-Souris-Balaton loams, 0 to 3 percent slopes	2.74	1.9%		lle	79
F1152B	Balaton-Souris-Svea loams, 0 to 4 percent slopes	2.66	1.8%		lle	77
F1102A	Hamerly-Wyard-Tonka complex, 0 to 3 percent slopes	2.35	1.6%		lle	72
F431A	Bearden silt loam, 0 to 2 percent slopes	0.36	0.2%		lle	81
F378A	Egeland-Embden fine sandy loams, 0 to 2 percent slopes	0.32	0.2%		llle	70
		Wei	ahted /	Average	2.72	70








Deeded Acres: 160 +/-Legal: SE¹/₄ 9-158-65 (Bethel Township) FSA Cropland Acres: 155.54 +/-(FSA Will Determine Exact Acres) Real Estate Taxes (2022): \$1,260.99

Crop	Acres	Yield			
Wheat	483.37	57 bu.			
Sunflowers	5.49	1,287 lbs.			
Soybeans	157.50	32 bu.			
Barley	5.56	51 bu.			
Canola	110.03	1,620 lbs.			
Total: 761.95 Acres					
*Note: Base	*Note: Base Acres Include Parcels 1-6				

Code	Soil Description	Acres	Percent of field	PI Legend	Non-Irr Class *c	Productivity Index
F805A	Bearden-Colvin silt loams, saline, 0 to 2 percent slopes	42.42	27.5%		IVw	49
F1153B	Souris-Balaton-Svea loams, 0 to 4 percent slope	36.41	23.6%		lle	82
F523A	Lowe-Fluvaquents, channeled complex, 0 to 2 percent slopes, frequently flooded	30.27	19.6%		Vlw	21
F1102A	Hamerly-Wyard-Tonka complex, 0 to 3 percent slopes	21.96	14.2%		lle	72
F329A	Wyndmere fine sandy loam, 0 to 2 percent slopes	12.52	8.1%		llle	60
F1101B	Hamerly-Wyard loams, 0 to 4 percent slopes	5.25	3.4%		lle	73
F1152B	Balaton-Souris-Svea loams, 0 to 4 percent slopes	4.32	2.8%		lle	77
F1012A	Parnell-Vallers, saline, complex, 0 to 2 percent slopes	1.04	0.7%		Vw	33
	Weighted Average					57

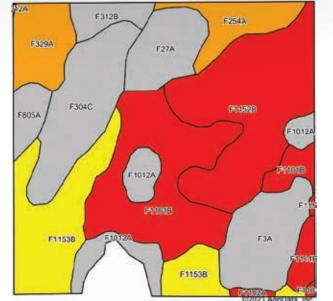




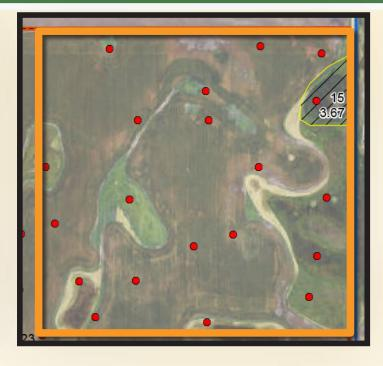


Deeded Acres: 160 +/-Legal: SW¹/₄ 10-158-65 (Bethel Township) FSA Cropland Acres: 153.26 +/-(FSA Will Determine Exact Acres) Real Estate Taxes (2022): \$1,161.95

Crop	Acres	Yield		
Wheat	483.37	57 bu.		
Sunflowers	5.49	1,287 lbs.		
Soybeans	157.50	32 bu.		
Barley	5.56	51 bu.		
Canola	110.03	1,620 lbs.		
Total: 761.95 Acres				
*Note: Base Acres Include Parcels 1-6				



SIZUZA ADRUATA. INC.			a Adhilata, Inc.			
Code	Soil Description	Acres	Percent of field	PI Legend	Non-Irr Class *c	Productivity Index
F1152B	Balaton-Souris-Svea loams, 0 to 4 percent slopes	30.17	19.7%		lle	77
F1101B	Hamerly-Wyard loams, 0 to 4 percent slopes	28.07	18.3%		lle	73
F1153B	Souris-Balaton-Svea loams, 0 to 4 percent slope	21.85	14.3%		lle	82
F304C	Coe-Binford complex, 6 to 9 percent slopes	16.73	10.9%		VIs	29
F3A	Parnell silty clay loam, 0 to 1 percent slopes	12.72	8.3%		Vw	25
F27A	Marysland loam, shaly, 0 to 1 percent slopes	9.03	5.9%		IVw	33
F1012A	Parnell-Vallers, saline, complex, 0 to 2 percent slopes	8.69	5.7%		Vw	33
F329A	Wyndmere fine sandy loam, 0 to 2 percent slopes	8.39	5.5%		llle	60
F254A	Divide loam, shaly, 0 to 2 percent slopes	7.16	4.7%		lls	58
F312B	Brantford-Coe complex, 2 to 6 percent slopes	3.80	2.5%		Ille	42
F805A	Bearden-Colvin silt loams, saline, 0 to 2 percent slopes	3.55	2.3%		IVw	49
F1144B	Barnes-Buse loams, 2 to 6 percent slopes	2.47	1.6%		lle	71
F1102A	Hamerly-Wyard-Tonka complex, 0 to 3 percent slopes	0.63	0.4%		lle	72
	Weighted Average					58.9





P1980 P1152B 3126 F1012A P1101B F1012A F312B F312B 1101B 11528 F1012A F1012A F1153B PHONE F1012A (P0101E)

Deeded Acres: 160 +/-Legal: SE¹/₄ 10-158-65 (Bethel Township) FSA Cropland Acres: 152.97 +/-(FSA Will Determine Exact Acres) Real Estate Taxes (2022): \$1,104.10

Crop	Acres	Yield		
Wheat	483.37	57 bu.		
Sunflowers	5.49	1,287 lbs.		
Soybeans	157.50	32 bu.		
Barley	5.56	51 bu.		
Canola	110.03	1,620 lbs.		
Total: 761.95 Acres				
*Note: Base	Acres Includ	e Parcels 1-6		

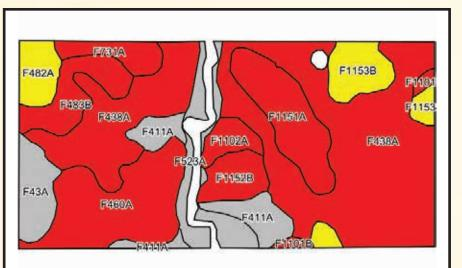
		1	1		1	
Code	Soil Description	Acres	Percent	PI Legend	Non-Irr	Productivity
			of field	_	Class *c	Index
F1012A	Parnell-Vallers, saline, complex, 0 to 2 percent slopes	37.78	25.3%		Vw	33
F1101B	Hamerly-Wyard loams, 0 to 4 percent slopes	33.36	22.3%		lle	73
F312B	Brantford-Coe complex, 2 to 6 percent slopes	25.54	17.1%		llle	42
F1152B	Balaton-Souris-Svea loams, 0 to 4 percent slopes	25.24	16.9%		lle	77
F1153B	Souris-Balaton-Svea loams, 0 to 4 percent slope	20.23	13.5%		lle	82
F1102A	Hamerly-Wyard-Tonka complex, 0 to 3 percent slopes	3.28	2.2%		lle	72
F1100B	Hamerly-Tonka complex, 0 to 4 percent slopes	2.41	1.6%		IVe	63
F1144B	Barnes-Buse loams, 2 to 6 percent slopes	1.61	1.1%		lle	71
	Weighted Average					59.3





Deeded Acres: 320 +/-Legal: N¹/₂ 21-158-65 (Bethel Township) FSA Cropland Acres: 308.62 +/-Real Estate Taxes (2022): \$2,981.85

Crop	Acres	Yield				
Wheat	163.24	57 bu.				
Sunflowers	1.85	1,287 lbs.				
Soybeans	53.19	32 bu.				
Barley	1.88	51 bu.				
Canola	37.15	1,620 lbs.				
Total: 257.31 Acres						



Code	Soil Description	Acres	Percent of field	PI Legend	Non-Irr Class *c	Productivity Index
F438A	Bearden-Lindaas silt loams, 0 to 2 percent slopes		42.6%		lle	76
F460A	Aberdeen-Bearden complex, 0 to 2 percent slopes		12.6%		lls	73
F1151A	Wyard-Souris-Balaton loams, 0 to 3 percent slopes		7.9%		lle	79
F411A	Fargo-Hegne silty clays, 0 to 1 percent slopes		5.3%		IVw	40
F483B	Great Bend-Zell silt loams, 2 to 6 percent slopes		5.1%		lle	75
F523A	Lowe-Fluvaquents, channeled complex, 0 to 2 percent slopes, frequently flooded		5.1%		VIw	21
F1153B	Souris-Balaton-Svea loams, 0 to 4 percent slope		4.7%		lle	82
F43A	Colvin silt loam, 0 to 1 percent slopes		4.0%		IVw	45
F482A	Great Bend-Overly silt loams, 0 to 2 percent slopes		3.7%		llc	85
F1152B	Balaton-Souris-Svea loams, 0 to 4 percent slopes		3.4%		lle	77
F731A	Swenoda fine sandy loam, 0 to 3 percent slopes		2.7%		llle	76
F1102A	A Hamerly-Wyard-Tonka complex, 0 to 3 percent slopes		2.1%		lle	72
F1101B	Hamerly-Wyard loams, 0 to 4 percent slopes	2.45	0.8%		lle	73
Weighted Average					2.42	70.4



Terms & Conditions

I. Terms and Conditions of Auction

The property will be offered for sale as seven (7) parcels. This online auction will be held from Tuesday, October 17, 2023 at

10:00am, CST until Tuesday, October 24, 2023 at 12:00noon, CST. All bids will be taken without regard to a prospective bidder's sex, race, color, religion or national origin.

A. If you are the successful bidder on this property, you will be required to provide a 10 PERCENT of the purchase price earnest money deposit and are required to complete and sign a North Dakota Real Estate Purchase Agreement provided by the Auctioneer.

B. If you are the successful bidder on this property, your 10% earnest money deposit will be held in escrow until the closing date. All documentation will be available for your review prior to commencement of the auction. All real estate sales must be closed and the total balance of the purchase price paid on or before November 20, 2023. During the days following the auction, you will be contacted by the closing agent to schedule your closing date and time.

II. Bidding Procedures

Bids will be taken only by those who have registered with our company online, at the live auction or in our office. Please retain your bidder number for the duration of the auction as you are responsible for your assigned number. The property is sold when the Auctioneer announces/publishes, "sold," identifies the winning bid number and the amount of the bid and the information is recorded by the Auctioneer or the clerk. The high bid cannot be withdrawn once the Auctioneer determines it to be the winning sale bid.

The property will be offered as seven (7) individual parcels. Bidding will be available online beginning Tuesday, October 17, 2023 at 10:00am, CST until Tuesday, October 24, 2023 at 12:00 noon, CST. This online auction will be subject to the automatic bid extend feature outlined in these terms and conditions. Online auctions are timed events and subject to extended bidding due to bidding activity. Any bid placed within five minutes of the auction ending, will automatically extend the auction for five minutes from the time the bid is placed. The auto-extend feature remains active until no further bids are placed within the five minute time frame. All decisions of Nikolaisen Land Company or Nikolaisen Auctions are final.

All bids will be visible online, but the identity of the bidders is confidential. In the event there are technical difficulties related to the server, software or any other online auction-related technologies, Nikolaisen Land Company and Nikolaisen Auctions reserve the right to extend bidding, continue the bidding or close the bidding. Neither the company providing the software nor Nikolaisen Land Company or Nikolaisen Auctions shall be held responsible for a missed bid or the failure of the software to function properly for any reason. Email notifications will be sent to registered bidders with updated information as deemed necessary by Nikolaisen Land Company or Nikolaisen Auctions.

III. Purchase Agreement, Marketability, Signing Area

At the auction completion, the successful high bidder must sign a North Dakota Real Estate Purchase Agreement to purchase this property for which it was the high bidder. An appointment date to close the transaction will be furnished to the Buyer after the Purchase Agreement is signed. The transaction must be closed and the money paid on or before November 20, 2023 or the Buyer will be in default and the earnest money paid herein will be forfeited to the Seller. The Auctioneer and the Seller assume that the bidders have inspected the property and are satisfied with the conditions of such property and accept that property in an "as is-where is" condition. The Buyer agrees to hold the Auctioneer and their client(s) harmless regarding any representation as to the status, zoning, condition and any other material representation regarding this property. It is the Buyer's responsibility to make needed repairs or improvements, if any to bring the property up to necessary state, local and federal codes. The Auctioneer and the seller obtained information from sources deemed reliable, but do not guarantee its accuracy. Due diligence of the property and related information by the buyer is strongly recommended.

IV. Forfeiture of Purchase

Money Paid Pursuant to the Terms of the Purchase Agreement. Buyer's failure to close the sale by the closing date due to insufficient funds, or for any other reason will result in the forfeiture of the Buyer's earnest money deposit.

V. Agency

Nikolaisen Land Company and Nikolaisen Auctions and their representatives are acting as agents for the Seller(s).

VI. Closing

At closing, the Buyer will be required to pay the difference between the purchase money deposit and the final selling price. Title insurance will not be furnished and any fees and closing costs regarding determination of title or title insurance purchase will be paid by the Buyer. Updated Abstracts of Record Title will be furnished to the Buyer prior to close for the Buyer's attorney to prepare a preliminary title opinion, if desired, by the Buyer or the Buyer's lender.

VII. Showing of Property

The property is accessible by highway, county and township roads for inspection. WHETHER OR NOT YOU ACTUALLY INSPECT THE PROPERTY, YOU WILL BE BOUND TO ACCEPT THE PROPERTY "AS IS-WHERE IS" AND WITH ALL FAULTS AND DEFECTS AND WITH NO EXPRESSED OR IMPLIED WARRANTY AS TO THE MARKETABILITY OR THE CONDITION THEREOF. It will be your responsibility to make any needed repairs, improvements or compliance requirements to bring the property to applicable codes.

This auction bidder's information (including these terms and conditions and any picture or description of any property) is for your information and convenience only. Nothing contained in this information shall be binding on the Seller of the property or the Auctioneer. Online announcements made on sale day by the Auctioneers of Nikolaisen Land Company/Nikolaisen Auctions, will take precedence over any printed materials. The Auctioneer reserves the right to preclude any person or entity from bidding if there is any question as to their/its credentials or fitness to bid.

We encourage you to inspect any property you wish to bid on. This property is subject to prior sale and bids will be taken until the last and final bid has been taken and accepted. The seller reserves the right to reject or accept any and all bids. Property will be sold as seven (7) parcels. The 2023 real estate taxes will be paid by the sellers. The 2024 real estate taxes will be paid by the buyer. Property will be sold free of 2024 cash rent contract. Cone-bottom bins & fans are excluded from Parcel 3. Sellers will retain 45% of the owned subsurface minerals. This auction is managed by Nikolaisen Land Company, Amy Nikolaisen, ND #951 • Tom Nikolaisen, ND #2038.



Buyers are urged to inspect the property. Property is being sold AS-IS, WHERE IS. Announcements made sale day take precedence over all printed materials.



418 Main St. • PO Box 7 • Cando, ND 58324 844.872.4289

www.nikolaisenlandcompany.com

More Information & Photos Here!





418 Main Street PO Box 7 Cando, ND 58324

Exclusive Online Only!1,280 +/- Acres
Towner County, NDOwner:
Private PartyLAND AUCTION

Bidding Opens: Tuesday, October 17, 2023 | 10 AM (CST)

Bidding (loses: Tuesday, October 24, 2023 | 12 PM (CST)



844.872.4289 www.nikolaisenlandcompany.com