


## 1 NORTH CENTRAL NORTH DAKOTA LAND AUCTIONS EVENT

768.28 +/- ACRES • BENSON & RAMSEY COUNTIES, ND

## Online Only! LAND AUCTION

Bidding Opens: Friday, November 10, 2023 | 10 AM (CST)

Bidding Closes: Thursday, November 16, 2023 | 12 PM (CST)



NIKOLAISEN LAND-COMPANY

844.872.4289

www.nikolaisenlandcompany.com



## **Property Information**

#### Welcome Prospective Bidders!

This auction consists of three parcels featuring WRP, CRP land that could be taken out of contract and wetlands with fantastic upland bird hunting. A majority of the property has fantastic access off of US Highway #2.

CRP Can be Cancelled Without Penalty!





NIKOLAISEN LAND.COMPANY



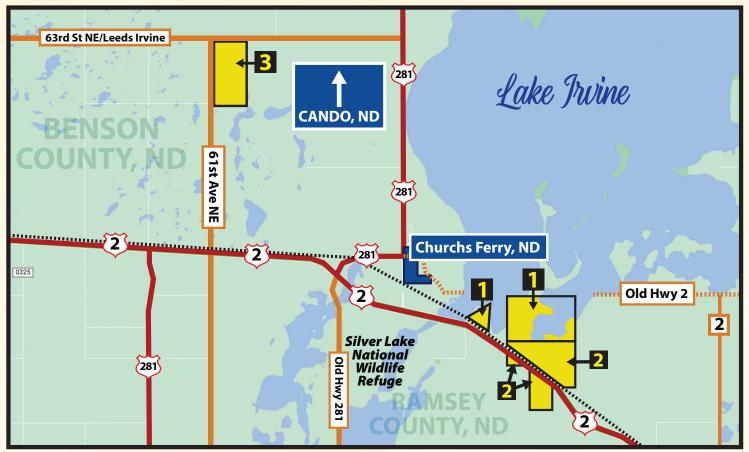
Tom Nikolaisen, Jr.
Auctioneer, Attorney, Realtor
Office: 701.968.4455
Cell: 701.303.0395
tom@nikolaisenlandcompany.com



Amy Nikolaisen
Auctioneer, Broker, Realtor
Office: 701.968.4455
Cell: 701.303.0392
amy@nikolaisenlandcompany.com


## **Property Location**











# Contact Auction Company for Copy of WRP Easement Information.

**Deeded Acres:** 259.17 +/- (Ramsey County, ND) **Legal:** 22.98 acres in NE<sup>1</sup>/<sub>4</sub> 7-155-66; N<sup>1</sup>/<sub>2</sub>NE<sup>1</sup>/<sub>4</sub>,

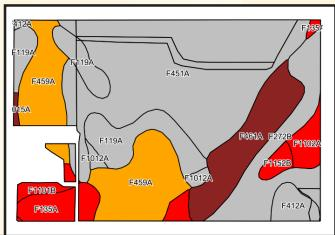
E<sup>1</sup>/<sub>2</sub>NW<sup>1</sup>/<sub>4</sub> Less 1.54 ST & 2.27 CO RD; S<sup>1</sup>/<sub>2</sub>NE<sup>1</sup>/<sub>4</sub> 8-155-66

(Coulee Township)

FSA Cropland Acres: 223.96 +/-

WRP Acres: 19.24 +/-

**Real Estate Taxes (2022):** \$293.43



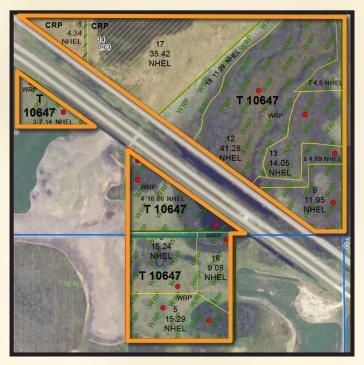
	SPRP 25 19 24 NHEL
10 25.3 NHEL	5 24 NHEL 6 5.02 NHEL
15 132.5 NHEL	T 10646
111 1241	16 15 23.8 NHEL
8.3 NHEL CRP 1 CRP	NHEL •

Crop	Acres	Yield			
Wheat	1.5	0			
Total: 1.5 Acres					

Crop	Acres	Yield			
Wheat	1.62	47 bu.			
Flax	0.18	18 bu.			
Soybeans	1.82	27 bu.			
Barley	1.21	62 bu.			
Total: 4.83 Acres					

Code	Soil Description	Acres	Percent of field	PI Legend	Non-Irr Class *c	Productivity Index
F451A	Hegne silty clay, saline, 0 to 1 percent slopes		38.0%		IVw	36
F459A	Aberdeen-Fargo silty clay loams, 0 to 2 percent slopes	38.12	17.1%		IVw	57
F119A	Vallers-Hamerly loams, saline, 0 to 3 percent slopes	24.04	10.8%		IVw	45
F272B	Arvilla-Sioux complex, 2 to 6 percent slopes	23.44	10.5%		Ille	36
F461A	F461A Aberdeen silt loam, 0 to 2 percent slopes		9.8%		lls	66
F135A	B5A Hamerly-Cresbard loams, 0 to 3 percent slopes		5.1%		lle	75
F412A	12A Hegne silty clay, 0 to 1 percent slopes		2.6%		IVw	40
F1102A	F1102A Hamerly-Wyard-Tonka complex, 0 to 3 percent slopes		2.3%		lle	72
F1101B	Hamerly-Wyard loams, 0 to 4 percent slopes	2.89	1.3%		lle	73
F1152B	F1152B Balaton-Souris-Svea loams, 0 to 4 percent slopes		1.2%		lle	77
F1012A	F1012A Parnell-Vallers, saline, complex, 0 to 2 percent slopes		1.0%		Vw	33
F1015A	F1015A Hamerly, saline-Wyard loams, 0 to 3 percent slopes		0.3%		IIIs	61
	Weighted Average					47.5

#### Parcel 2





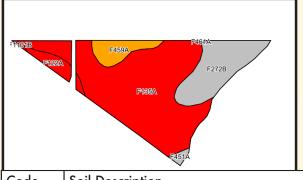
Deeded Acres: 189.11 +/- (Ramsey County, ND)
Legal: W1/2SE1/4 & NE1/4SW1/4 Less to State for Hwy;
E1/2SE1/4 Less RR & Part to State for Hwy in 8-155-66 &
NW1/4NE1/4 17-155-66 (Coulee Township)

**CRP Acres:** 39.76 Acres - \$81.31/ac. = \$3,233.00/yr.

Expires 9/30/2032 **WRP Acres:** 151.57 +/-

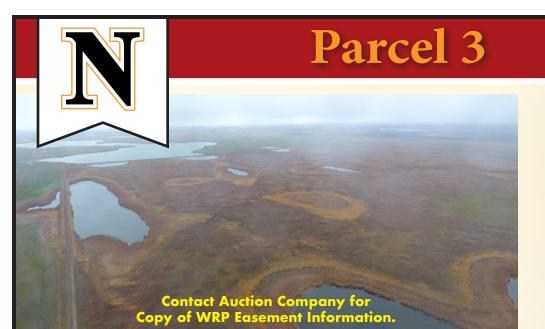
**Real Estate Taxes (2022):** \$482.98

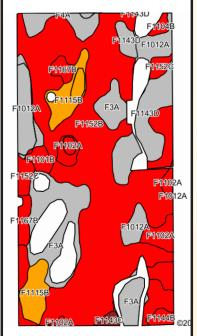
## Fantastic Hunting Parcel!





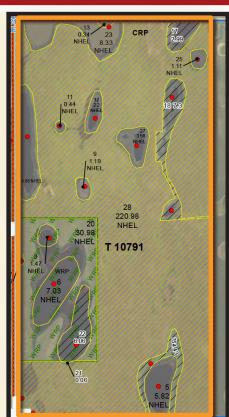
Code	Soil Description		Percent of field	PI Legend	Non-Irr Class *c	Productivity Index
F135A	Hamerly-Cresbard loams, 0 to 3 percent slopes	33.68	66.0%		lle	75
F272B			20.7%		Ille	36
F459A	Aberdeen-Fargo silty clay loams, 0 to 2 percent slopes		7.3%		IVw	57
F122A	2A Svea-Cresbard loams, 0 to 3 percent slopes		4.5%		llc	79
F451A	F451A Hegne silty clay, saline, 0 to 1 percent slopes		1.1%		IVw	36
F1101B	Hamerly-Wyard loams, 0 to 4 percent slopes	0.16	0.3%		lle	73
F461A	Aberdeen silt loam, 0 to 2 percent slopes		0.1%		lls	66
Weighted Average					2.37	65.4





(	Crop	Acres	Yield
,	Wheat	6.28	47 bu.
	Flax	0.69	18 bu.
	Soybeans	7.02	27 bu.
	Barley	4.68	62 bu.
П.			

Total: 18.67 Acres



Deeded Acres: 320 +/- (Benson County, ND)

Legal: W½ 22-156-67 (Irvine Township)
FSA Cropland Acres: 292.41 +/-

**CRP Acres:** 220.98 Acres - \$67.19/ac. = \$14,848.00/yr.

Expires 9/30/2032 **WRP Acres:** 39.74 +/-

Real Estate Taxes (2022): \$2,428.61

Code	Soil Description	Acres	Percent of field	PI Legend	Non-Irr Class *c	Productivity Index			
F1152B	Balaton-Souris-Svea loams, 0 to 4 percent slopes	149.26	52.7%		lle	77			
F3A	Parnell silty clay loam, 0 to 1 percent slopes	30.77	10.9%		Vw	25			
F1143D	Buse-Barnes-Langhei loams, 4 to 15 percent slopes	22.46	7.9%		Vle	47			
F1012A	Parnell-Vallers, saline, complex, 0 to 2 percent slopes	20.39	7.2%		Vw	33			
F1115B	Parnell-Hamerly-Vallers, saline, complex, 0 to 4 percent slopes	17.99	6.4%		Vw	51			
F1102A	Hamerly-Wyard-Tonka complex, 0 to 3 percent slopes	13.98	4.9%		lle	72			
F4A	Southam silty clay loam, 0 to 1 percent slopes	7.63	2.7%		VIIIw	10			
F1167B	Balaton-Wyard-Hamerly loams, 0 to 4 percent slopes	6.22	2.2%		lle	74			
F1152C	Balaton-Souris-Svea loams, 3 to 9 percent slopes	5.68	2.0%		Ille	75			
F1101B	Hamerly-Wyard loams, 0 to 4 percent slopes	3.24	1.1%		lle	73			
F1144B	Barnes-Buse loams, 2 to 6 percent slopes	2.29	0.8%		lle	71			
F1104B	Hamerly-Balaton loams, 0 to 4 percent slopes	1.67	0.6%		lle	75			
F1143C	Buse-Barnes loams, 3 to 9 percent slopes	1.62	0.6%		IVe	65			
		W	/eighted	Weighted Average 3.24 61.8					



### **Terms & Conditions**

#### I. Terms and Conditions of Auction

The property will be offered for sale as three (3) parcels. This online auction will be held from Friday, November 10, 2023 at 10:00am, CST until Thursday, November 16,

2023 at 12:00noon, CST. All bids will be taken without regard to a prospective bidder's sex, race, color, religion or national origin.

A. If you are the successful bidder on this property, you will be required to provide a 10 PERCENT of the purchase price earnest money deposit and are required to complete and sign a North Dakota Real Estate Purchase Agreement provided by the Auctioneer.

B. If you are the successful bidder on this property, your 10% earnest money deposit will be held in escrow until the closing date. All documentation will be available for your review prior to commencement of the auction. All real estate sales must be closed and the total balance of the purchase price paid on or before December 18, 2023. During the days following the auction, you will be contacted by the closing agent to schedule your closing date and time.

#### **II. Bidding Procedures**

Bids will be taken only by those who have registered with our company online, at the live auction or in our office. Please retain your bidder number for the duration of the auction as you are responsible for your assigned number. The property is sold when the Auctioneer announces/publishes, "sold," identifies the winning bid number and the amount of the bid and the information is recorded by the Auctioneer or the clerk. The high bid cannot be withdrawn once the Auctioneer determines it to be the winning sale bid.

The property will be offered as three (3) individual parcels. Bidding will be available online beginning Friday, November 10, 2023 at 10:00am, CST until Thursday, November 16, 2023 at 12:00 noon, CST. This online auction will be subject to the automatic bid extend feature outlined in these terms and conditions. Online auctions are timed events and subject to extended bidding due to bidding activity. Any bid placed within five minutes of the auction ending, will automatically extend the auction for five minutes from the time the bid is placed. The auto-extend feature remains active until no further bids are placed within the five minute time frame. All decisions of Nikolaisen Land Company or Nikolaisen Auctions are final.

All bids will be visible online, but the identity of the bidders is confidential. In the event there are technical difficulties related to the server, software or any other online auction-related technologies, Nikolaisen Land Company and Nikolaisen Auctions reserve the right to extend bidding, continue the bidding or close the bidding. Neither the company providing the software nor Nikolaisen Land Company or Nikolaisen Auctions shall be held responsible for a missed bid or the failure of the software to function properly for any reason. Email notifications will be sent to registered bidders with updated information as deemed necessary by Nikolaisen Land Company or Nikolaisen Auctions.

III. Purchase Agreement, Marketability, Signing Area

At the auction completion, the successful high bidder must sign a North Dakota Real Estate Purchase Agreement to purchase this property for which it was the high bidder. An appointment date to close the transaction will be furnished to the Buyer after the Purchase Agreement is signed. The transaction must be closed and the money paid on or before December 18, 2023 or the Buyer will be in default and the earnest money paid herein will be forfeited to the Seller(s).

The Auctioneer and the Seller(s) assume that the bidders have inspected the property and are satisfied with the conditions of such property and accept that property in an "as is—where is" condition. The Buyer agrees to hold the Auctioneer and their client(s) harmless regarding any representation as to the status, zoning, condition and any other material representation regarding this property. It is the Buyer's responsibility to make needed repairs or improvements, if any to bring the property up to necessary state, local and federal codes. The Auctioneer and the seller obtained information from sources deemed reliable, but do not guarantee its accuracy. Due diligence of the property and related information by the buyer is strongly recommended.

#### IV. Forfeiture of Purchase

Money Paid Pursuant to the Terms of the Purchase Agreement. Buyer's failure to close the sale by the closing date due to insufficient funds, or for any other reason will result in the forfeiture of the Buyer's earnest money deposit.

#### V. Agency

Nikolaisen Land Company and Nikolaisen Auctions and their representatives are acting as agents for the Seller(s).

#### VI. Closing

At closing, the Buyer will be required to pay the difference between the purchase money deposit and the final selling price. Title insurance will not be furnished and any fees and closing costs regarding determination of title or title insurance purchase will be paid by the Buyer. Updated Abstracts of Record Title will be furnished to the Buyer prior to close for the Buyer's attorney to prepare a preliminary title opinion, if desired, by the Buyer or the Buyer's lender.

VII. Showing of Property

The property is accessible by highway, county and township roads for inspection. WHETHER OR NOT YOU ACTUALLY INSPECT THE PROPERTY, YOU WILL BE BOUND TO ACCEPT THE PROPERTY "AS IS-WHERE IS" AND WITH ALL FAULTS AND DEFECTS AND WITH NO EXPRESSED OR IMPLIED WARRANTY AS TO THE MARKETABILITY OR THE CONDITION THEREOF. It will be your responsibility to make any needed repairs, improvements or compliance requirements to bring the property to applicable codes.

This auction bidder's information (including these terms and conditions and any picture or description of any property) is for your information and convenience only. Nothing contained in this information shall be binding on the Seller(s) of the property or the Auctioneer. Online announcements made on sale day by the Auctioneers of Nikolaisen Land Company/Nikolaisen Auctions, will take precedence over any printed materials. The Auctioneer reserves the right to preclude any person or entity from bidding if there is any question as to their/its credentials or fitness to bid.

We encourage you to inspect any property you wish to bid on. This property is subject to prior sale and bids will be taken until the last and final bid has been taken and accepted. The seller(s) reserves the right to reject or accept any and all bids. Property will be sold as three (3) parcels. The 2023 real estate taxes will be paid by the seller(s). The 2024 real estate taxes will be paid by the buyer. CRP contracts may be cancelled if the buyer desires. For the ones not cancelled, 10/1/23 - 9/30/24 payment will be prorated to the date of close. Seller(s) will not retain any of the owned surface or subsurface minerals. This auction is managed by Nikolaisen Land Company, Amy Nikolaisen, ND #951 • Tom Nikolaisen, ND #2038.



Buyers are urged to inspect the property. Property is being sold AS-IS, WHERE IS. Announcements made sale day take precedence over all printed materials.



418 Main St. • PO Box 7 • Cando, ND 58324

844.872.4289

www.nikolaisenlandcompany.com

More Information & Photos Here!





418 Main Street PO Box 7 Cando, ND 58324

